

UNIVERSITY OF CAMBRIDGE INTERNATIONAL EXAMINATIONS General Certificate of Education Ordinary Level

GEOGRAPHY 2217/23

Paper 2 May/June 2013

INSERT

2 hours 15 minutes

READ THESE INSTRUCTIONS FIRST

This Insert contains Photograph A for Question 4, Fig. 7 and Table 7 for Question 7 and Photographs B and C and Table 11 for Question 8.

The Insert is **not** required by the Examiner.

This document consists of 5 printed pages and 3 blank pages.



Photograph A for Question 4


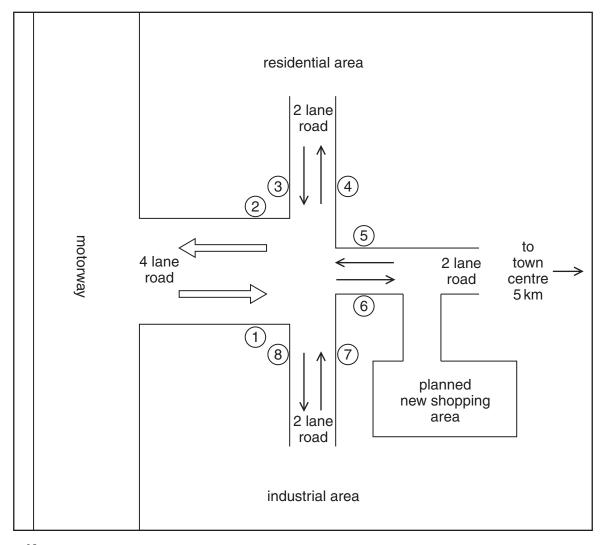


Fig. 7 for Question 7

Sketch map of road junction



Key

1 traffic survey site

direction of traffic movement at road junction


Table 7 for Question 7

Index of traffic flow

Time of survey	site 1	site 2	site 3	site 4	site 5	site 6	site 7	site 8
08.00 to 09.00	1650	1305	220	120	260	580	283	324
11.00 to 12.00	1210	1145	218	233	315	388	315	348
14.00 to 15.00	1120	1254	198	182	414	295	304	319
17.00 to 18.00	1400	1442	116	390	592	271	245	196

4

Photograph B for Question 8



Photograph C for Question 8



Table 11 for Question 8

Wetted perimeter and average velocity measurements

Site	Wetted perimeter (m)	Average velocity (m/s)		
1	3.5	0.29		
2	5.1	0.43		
3	7.4	0.37		
4	7.8	0.46		
5	12.1	0.47		

BLANK PAGE

BLANK PAGE

BLANK PAGE

Permission to reproduce items where third-party owned material protected by copyright is included has been sought and cleared where possible. Every reasonable effort has been made by the publisher (UCLES) to trace copyright holders, but if any items requiring clearance have unwittingly been included, the publisher will be pleased to make amends at the earliest possible opportunity.

University of Cambridge International Examinations is part of the Cambridge Assessment Group. Cambridge Assessment is the brand name of University of Cambridge Local Examinations Syndicate (UCLES), which is itself a department of the University of Cambridge.